

Alignment Alternatives and Planning and Environmental Linkages (PEL) Study

Introductions

RTC Staff
Consultant Team
TAC Members



Vision Statement



Enhance mobility and connectivity between growing communities and facilitate safe and equitable access to economic and recreational opportunities while preserving the character and heritage of the area.

Project Study Area





Project Overview



Scope of Work

Goals/Objectives

- Recommendations for Operational/Safety Improvements on Existing Eagle Canyon Drive
- Planning and Environmental Linkages (PEL) Checklist
- Preferred Alignment for Extension
- Enhanced Connectivity/Emergency Access
- Infrastructure/Economic Development Opportunities

Corridor Study Approach



Existing and Future Conditions Analysis

- Review Existing Studies
- Traffic and Safety Analysis
- Multimodal Analysis
- Land Use Analysis
- Environmental Analysis/PEL

Public Engagement & Outreach



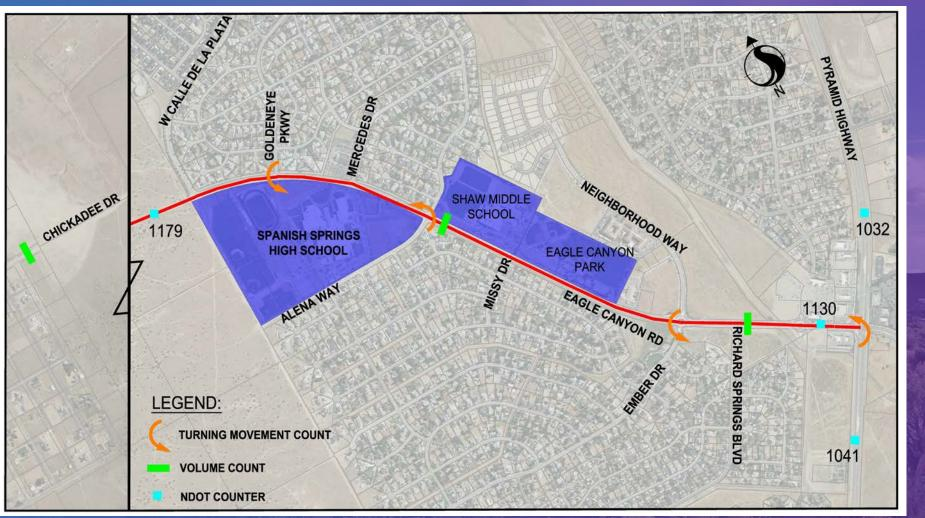
- Reno-Sparks Indian Colony
- Private Sector Forum?

Project Schedule



					RT	C Ea	gle	Cany	on E	xte	nsio	n A	lignr	nen	t Al	tern	ative	es a	nd P	lan	ning	g and	l Lin	kage	s Sti	ıdy	RTC Eagle Canyon Extension Alignment Alternatives and Planning and Linkages Study														
	Project Schedule																																								
Milestone		OCT 19			NOV 19			DEC 19			JAN 20			FEB 20				MAR 20			APR 20			MAY 20				JUN 20			JUL 20			AUG 20				SEPT 20			
Project Coordination Meeting with RTC			*			*			*	e.			*			*				*			*			*				*			*			,	£			*	
Project TAC Meeting #1 ¹ Thanksgiving November 28-29						*1																																			
Project TAC Meeting #2															*																										
Preliminary Studies: Traffic Counts, Safety, Transit, Ped/Bicycle, ROW, Drainage																																									
Environmental Analyses																																									
Public Information Meeting/Workshop Meetings #1 &2										Ι						*	*																								
Traffic Analysis																																									
Alignment Analysis																																									
Project TAC Meeting #3																				*																					
Alternatives Analysis																																									
Draft Report																																									
Proejct TAC Meeting #4																															*						Τ	Τ			
Public Information Meeting/Workshop Meetings #3 &4																																	*	*							
Revised Report																																									
Final Report																																									

Traffic Counts





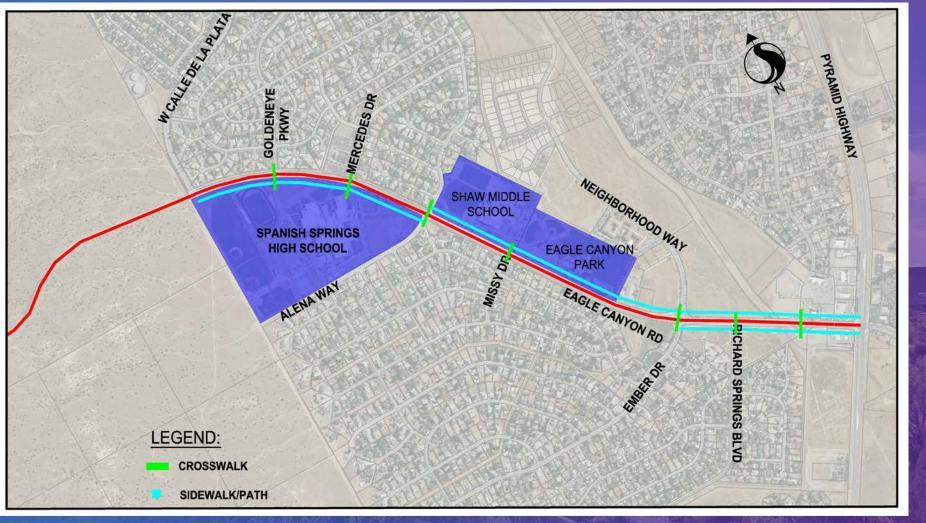
Preliminary Crash Data







Existing Pedestrian Facilities



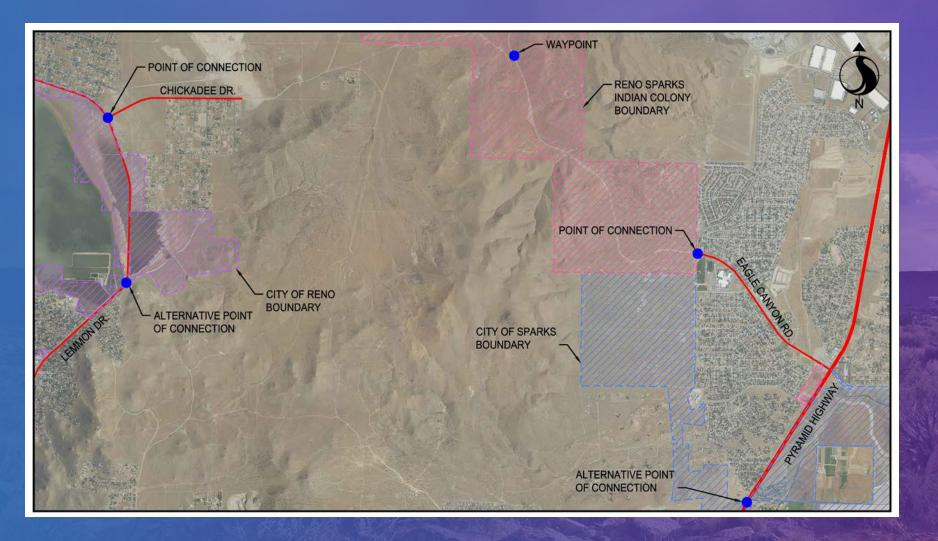
Drone Footage of School Activity





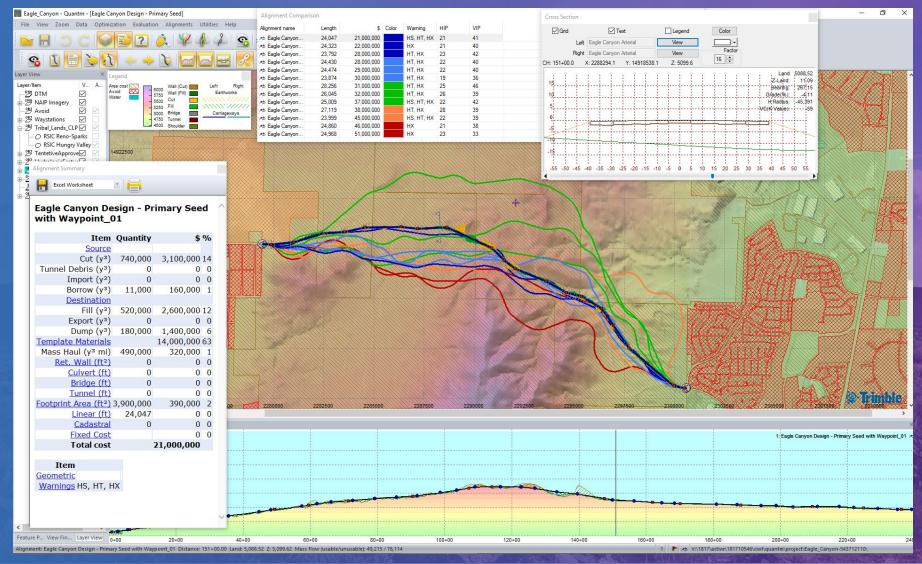
Potential Roadway Connections







Preliminary Alignment Alternatives



Substantion COMMUNITIES S Substantion Communities States CALLE CANYON EXTENSION References to security manual

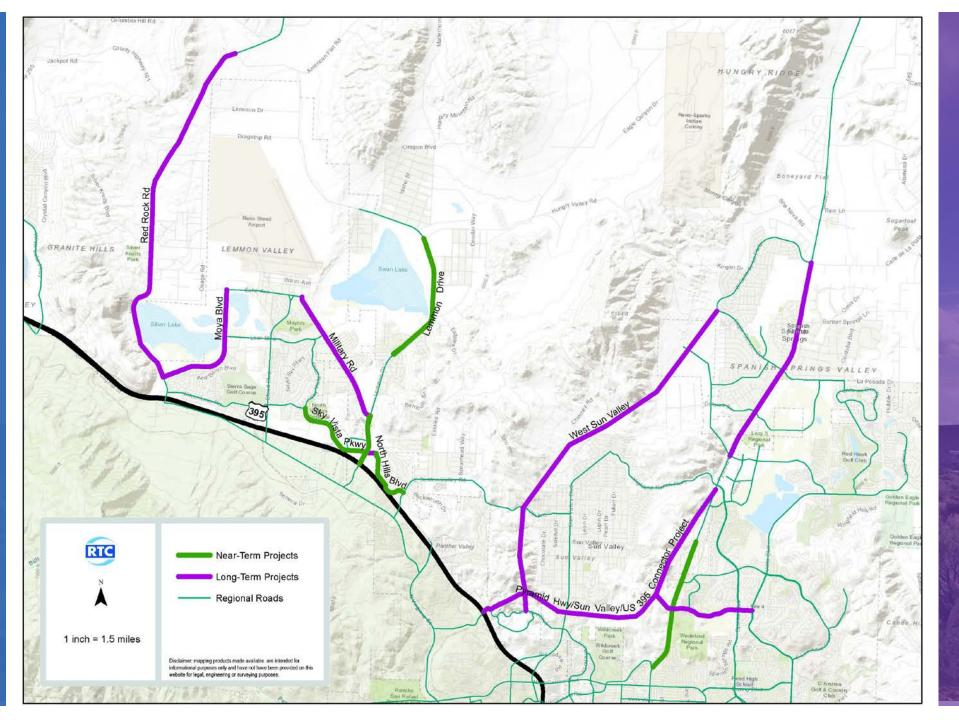
Preliminary Alignment Alternatives

Lemmon Drive Capacity Project
Sky Vista Pkwy Widening
North Hills Blvd Reconstruct
Pyramid Hwy-US 395 Connection Project



2040 RTP Future Projects

 Military Road Widening Buck Drive Widening Moya Blvd Widening Red Rock Road Widening West Sun Valley Arterial Other Potential Concepts to be Explored in **2050 RTP Development**





Discussion



Other ConsiderationsStakeholders

Project Team



Dan Doenges RTC Project Manager ddoenges@rtcwashoe.com

Trina Magoon Stantec Project Manager trina.magoon@stantec.com

Joe Mactutis Stantec Transportation Technical Lead joseph.mactutis@stantec.com

Your RTC. Our Community.

rtcwashoe.com

